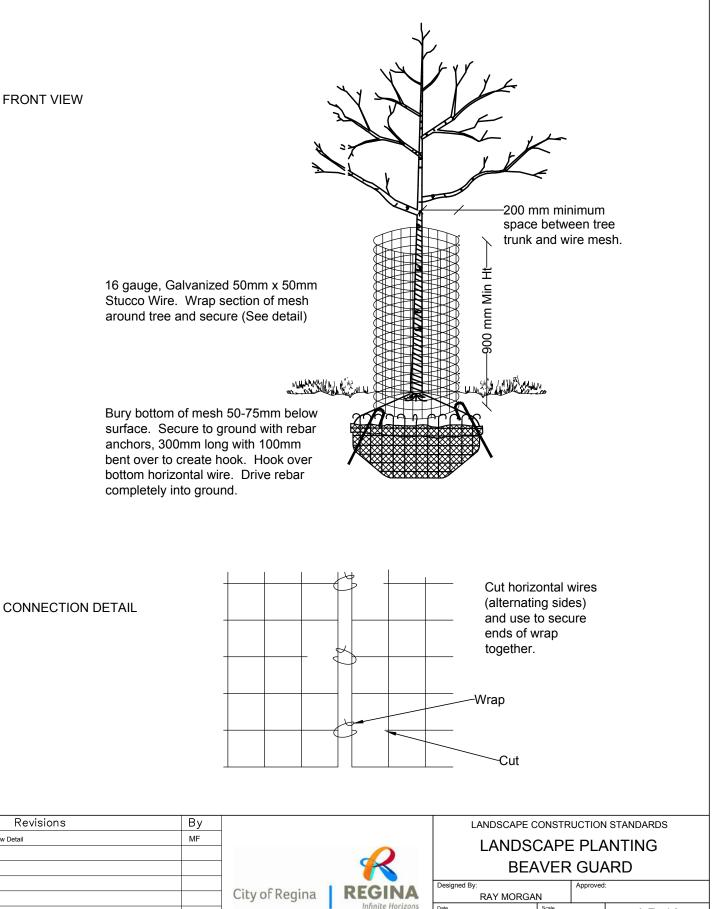


Date

Feb-2010 New Detail

Revisions



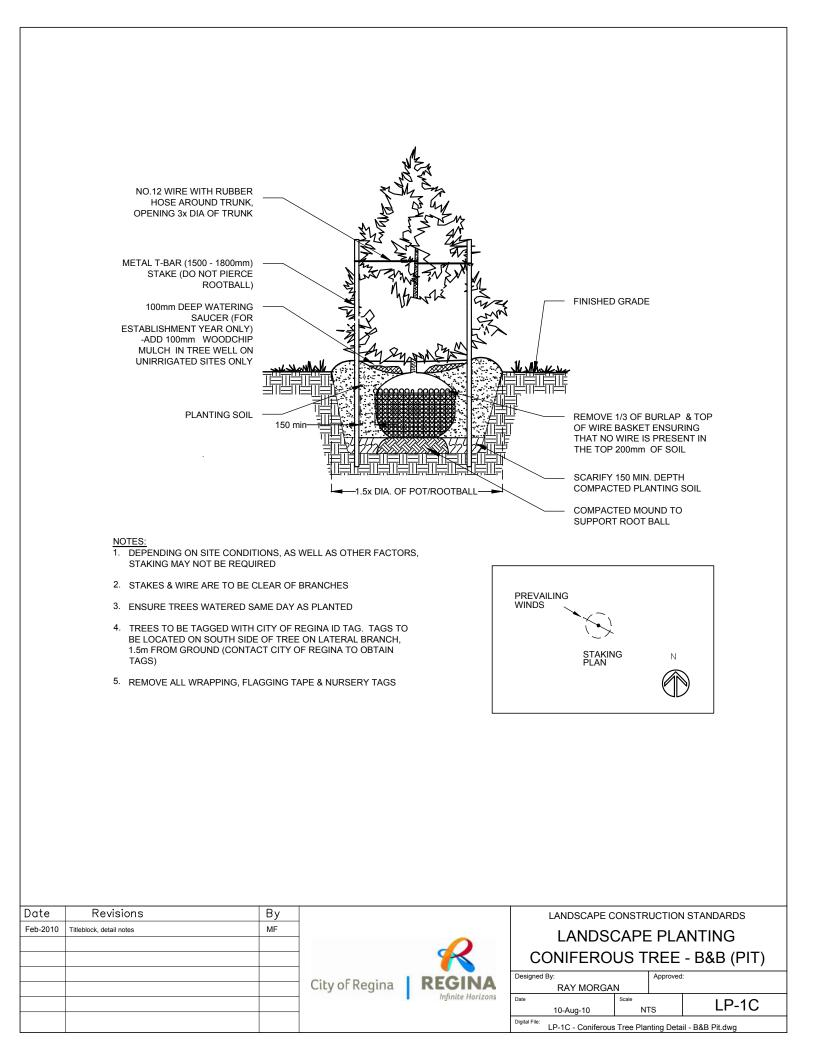
LP-10

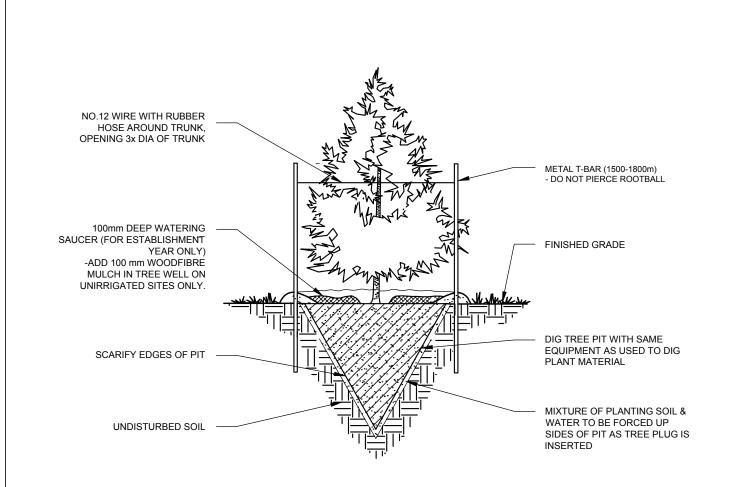
NTS

5-Aug-10

LP10 - Beaver guard detail.dwg

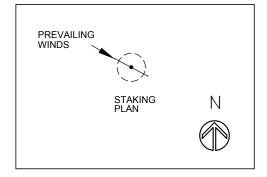
Digital File



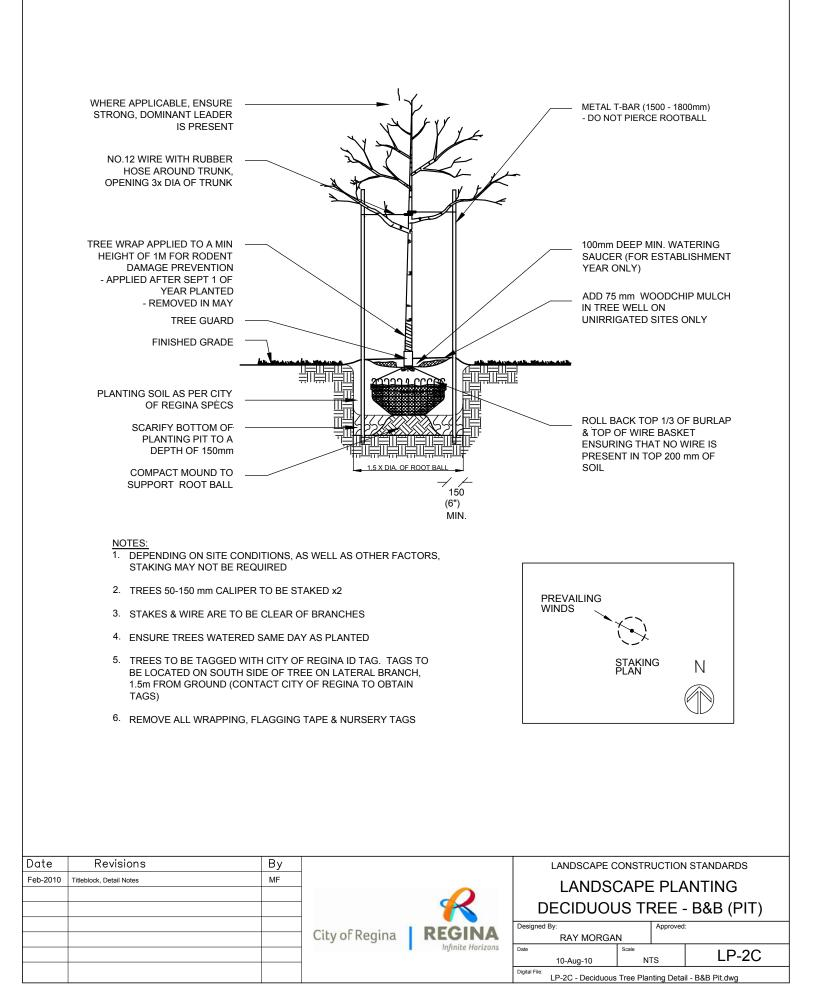


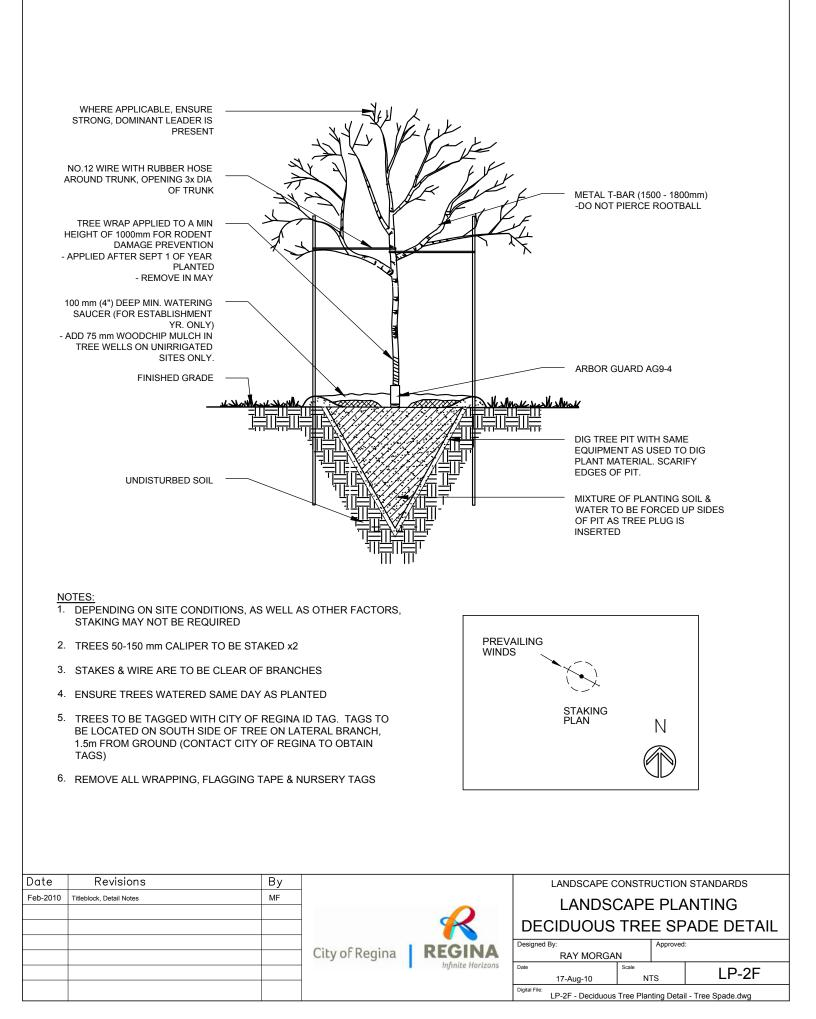
## NOTES:

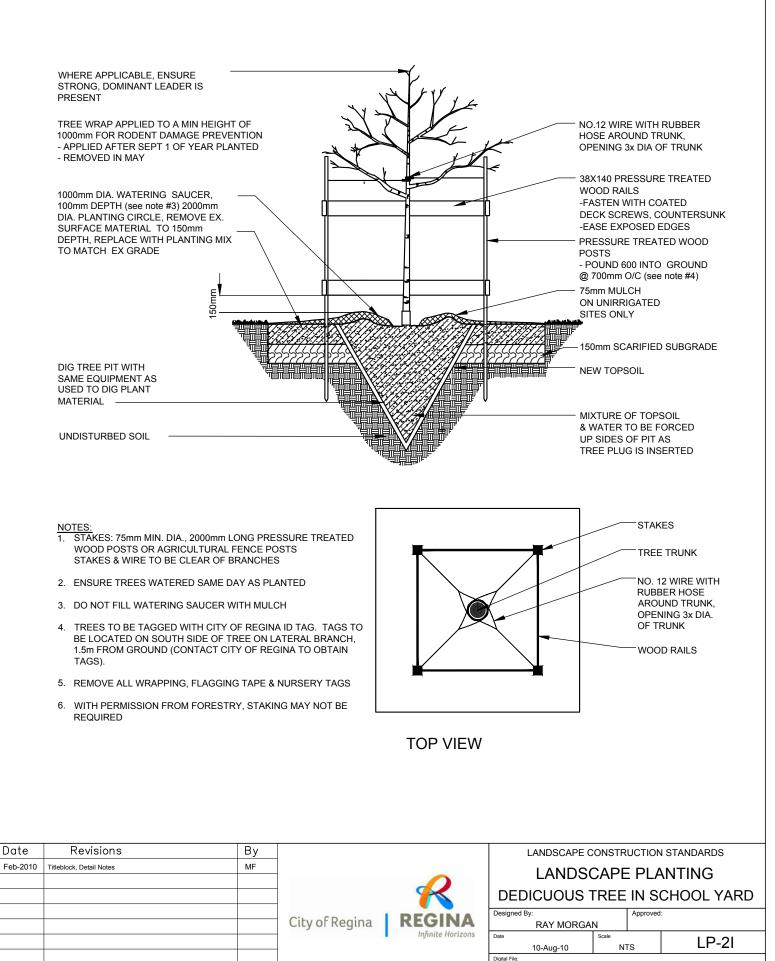
- DEPENDING ON SITE CONDITIONS, AS WELL AS OTHER FACTORS, STAKING MAY NOT BE REQUIRED
- 2. STAKES & WIRE ARE TO BE CLEAR OF BRANCHES
- 3. ENSURE TREES WATERED SAME DAY AS PLANTED
- TREES TO BE TAGGED WITH CITY OF REGINA ID TAG. TAGS TO BE LOCATED ON SOUTH SIDE OF TREE ON LATERAL BRANCH, 1.5m FROM GROUND (CONTACT CITY OF REGINA TO OBTAIN TAGS)
- 5. REMOVE ALL WRAPPING, FLAGGING TAPE & NURSERY TAGS



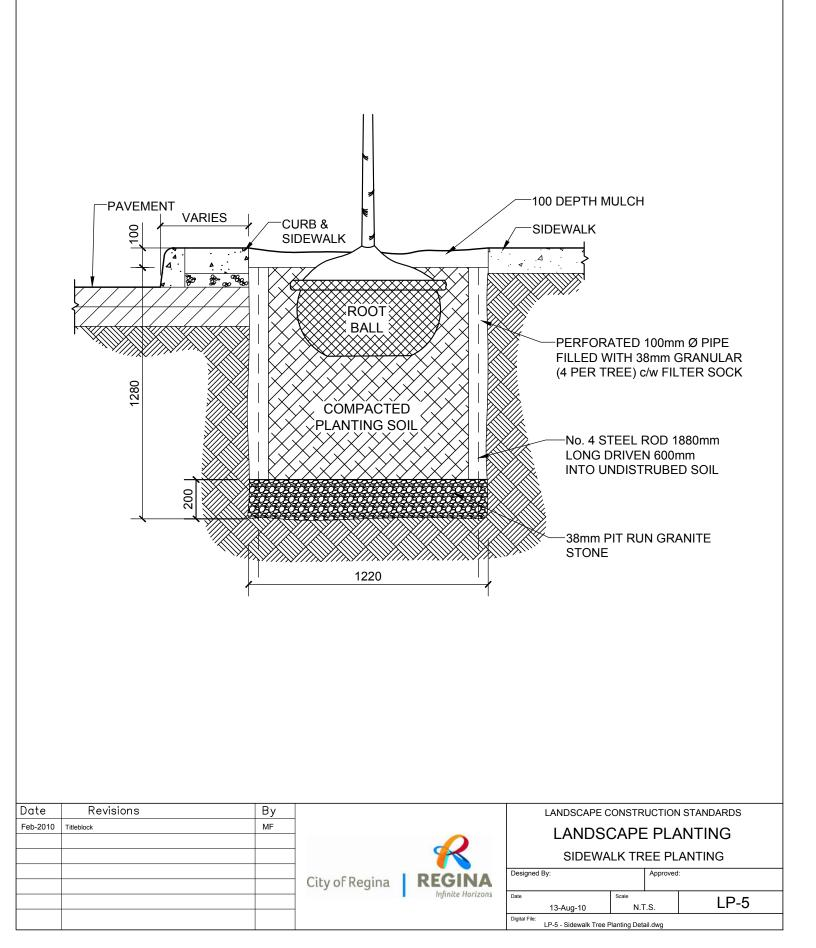
Date	Revisions	By	LANDSCAPE CONSTRUCTION STANDARDS					
Feb-2010	Titleblock, detail notes	MF		0	LANDSCAPE PLANTING			
				$\sim$	CONIFEROUS TREE - TREE SPADE			
			City of Regina	REGINA	Designed By: Approv RAY MORGAN		Approved:	
				Infinite Horizons	Date 13-Aug-10	Scale NTS	s	LP-1E
					Digital File: LP-1E - Coniferous Tree Planting Detail - Tree Spade.dwg			







un rine.	LP-2I - Deciduous Tree Planting Detail in Schol Yard -	Free Spade.dwg
----------	--	----------------



NOTE: THIS DETAIL IS DESIGNED FOR A 3.6m WID TREES SPACED AT 10m o/c TO ACCOMODA TREE W/400TRUNK AT MATURTY. ANY VARIATIONS IN TREE SPACING OR MEDIAN ADJUSTMENTS TO THE DETAIL TO MEET N VOLUME.	TE 28m3 OF SOIL PER SIGNIFICANT WIDTH WILL REQUIRE	STAKE AT 45° TO CURB WI STAKES TOWARD TRAFFIC
CONCRETE APRON		SHED GRADE
Date Revisions Feb-2010 Titleblock		BGRADE TO 150 DEPTH FIRST 150 (6°) OF NG SOIL LANDSCAPE CONSTRUCTION STANDARDS LANDSCAPE PLANTING MEDIAN TREE PLANTING-CONTINUOUS SOIL TRENCH Designed By: RAY MORGAN Date 13-Aug-10 NTS LP-6A

